# Planning your Peace River Canoe Trip

The Peace River is a unique place that holds a variety of wilderness experiences for a variety of different groups. No matter what your group's goals and experience levels, we can help you plan the canoe trip that best fits your crew.

## **POINTS COVERED IN THIS GUIDE:**

- 1) WHY GO RIVER TRIPPING?
- 2) SEASONAL WEATHER, RIVER CONDITIONS
- 3) BEST TIMES
- 4) BEST PLACES
- 5) PADDLING SKILL REQUIREMENTS
- 6) LOGISTICS AND SAFETY
- 7) GEAR CHECKLIST
- 8) MAPS, GUIDES, PUT-IN AND TAKE-OUT LOCATIONS
- 9) TERESA GRIFFITH DISTANCE GUIDE

For personal assistance in trip planning call 877-835-1277(USA and Canada) or +1 835-1271 (International) and talk to Anne

#### 1) WHY GO RIVER TRIPPING?

Many people are unable to really express what they get, or hope to get, from wilderness river tripping. Like planning any trip, there are pitfalls, so the payoffs need to be real and possible!

Add this (totally non-exhaustive!) list of benefits to your own:

- Leave stress and worries behind
- Challenge yourself mentally and physically
- Spiritual healing from nature
- Connect on a deeper level with special people
- Learn, practice and improve outdoor and photography skills
- Try out new gear and stretch your skill level
- Play and chill
- Teambuilding

How long should you plan for? 5 days or more is an ideal amount of time to allow time to leave the hustle bustle at home and get into rhythm with the wilderness. That said, you can still have a great time on a shorter trip.

## 2) SEASONAL WEATHER, RIVER CONDITIONS

#### WEATHER

12 PM

10 AM

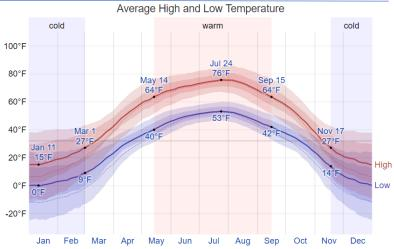
8 AM

6 AM

4 AM 2 AM

Jan Feb Mar Apr May Jun Jul

•



*The daily average high (red line) and low (blue line) temperature, with 25th to 75th and 10th to 90th percentile bands. The thin dotted lines are the corresponding average perceived temperatures.* 



Daily Chance of Precipitation

*The percentage of days in which various types of precipitation are observed, excluding trace quantities: rain alone, snow alone, and mixed (both rain and snow fell in the same day).* 



Noon

Solar Midnight

Sunrise

DST Nov 3

*day).* Sunrise & Sunset with Twilight and Daylight Saving Time

The solar day over the course of the year 2019. From bottom to top, the black lines are the previous solar midnight, sunrise, solar noon, sunset, and the next solar midnight. The day, twilights (civil, nautical, and astronomical), and night are indicated by the color bands from yellow to gray. The transitions to and from daylight saving time are indicated by the 'DST'

Aug Sep Oct Nov Dec

Jun 18

5:00 AM

#### • WEATHER (cont'd)

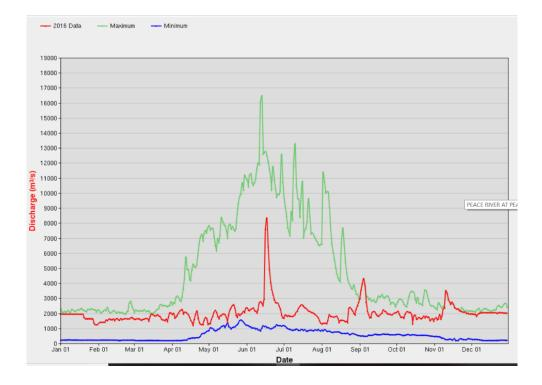
 Shoulder season paddling May to mid-June and mid-September to mid October can have unpredictable conditions, both in weather and river flows. Residual ice on the south banks of the river in early spring can limit access. Later in the fall, frost and snow are not impossible. *For more detailed weather information, go* to <u>this site</u>

#### RIVER CONDITIONS

The Peace River flow levels are consistently inconsistent. The combination of precipitation, and the powers that be regulating the Bennett Dam near Hudson's Hope BC, make it basically unpredictable on any given day.

However, in general river flows are likely to be highest in June of any given year. It's always good to check seasonal or current conditions of the river, and campsite access. Find <u>current river flow conditions here</u>.

- <u>At High water levels</u>: Caution is needed in entering and exiting the river. You're going to get where you're going much faster than average. Fishing isn't going to be great. Finding camping spots on islands and riverbanks could be more challenging but not impossible.
- <u>At Low water levels</u>: great for fishing and swimming. You might get stuck occasionally on sand bars. Lots of choices for camping spots. In these conditions the <u>Backroads map book</u> for Northern Alberta is a great resource as it notes the deepest channels around islands
- Variability can be a lot on a daily basis so <u>never leave a boat untied overnight</u>, or you might be walking or swimming to your destination the next day



The red line shows the 2016 levels, green is the max over last 77 years, and blue is historical minimum.

#### 3) BEST TIMES

- Fishing: any time but amateurs will find it easier in clearer water of Aug-Oct
- Berry picking: mid-June to late July
- Swimming in the river: Late July, August NOTE: *the Peace has a very strong current and swimming should only be done in side pools and backwaters, A HIGH DEGREE OF CAUTION IS REQUIRED FOR CHILDREN, DOGS, OR POOR SWIMMERS*
- Almost no signs of civilization on the river: spring and fall
- Wild flowers: June
- Spectacular colors and awesome sunsets: September
- Northern Lights: October to May
- Bird migrations: mid Sept. to mid October
- Bugs if problematic, they will be at their peak in June. However most years bugs are not going to be a significant factor until you get to the more northern reaches, ie north of the Manning area (Guide #19)

#### 4) BEST PLACES

- There are multiple possible entry points along the river. (see Distance Guide below).
  The upper part of the river is the most scenic, (upstream from our location) since the hills get progressively lower as you finally reach Fort Vermilion.
- Exposure to civilization is least on the upper (above Pratt's Landing) and lower( after Peace Island) parts of the river

## 5) PADDLING SKILLS AND RIVER TRIPPING EXPERIENCE REQUIREMENTS

- The Peace is a relatively benign river, with no significant rapids from any start point below the Bennet Dam to Fort Vermilion. However, note that the Vermilion Chutes at Fort Vermilion are impassable by canoe and must be bypassed or portaged.
- Nevertheless, the Peace is large and deep, and its strong current and unpredictable back-currents should always be respected
- To avoid potential pitfalls, be sure to acquire basic paddling and outdoor skills, reasonable fitness, and get local current advice and good maps. Good planning is essential for a successful trip.
- With a good leader, the Peace is an excellent venue for families and beginners

## 6) LOGISTICS AND SAFETY

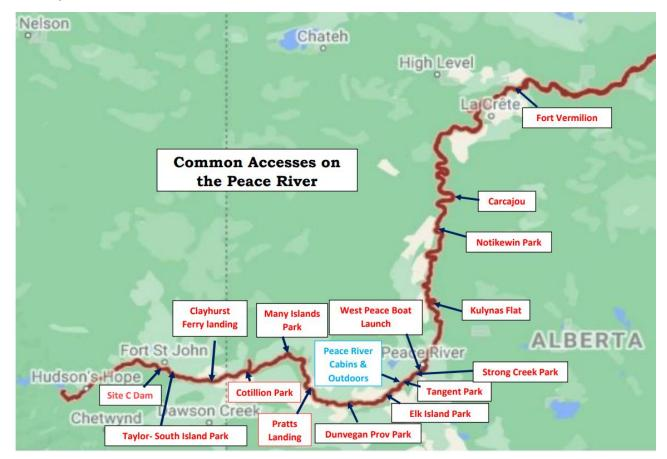
- Planning your put in and take out:
  - The top end of the river is the Bennett Dam, you will have to enter below the dam. The distance from Hudson's Hope to Fort Vermilion is 812 kms, so there are lots of choices for trip duration and locations.
  - Site C dam: water access through the Site C dam site has been stopped as of fall 2020. This means boat access through the dam site is no longer possible.
  - Check the <u>Site C Project Website</u> for updated information regarding passage around the site. To avoid the area altogether, plan to put in at the Taylor BC landing (Teresa Griffiths Guide 5, see below)
  - There is excellent highway access to some put points along the river but many gravel access roads and landings can be damaged, impassable or even closed. Contact Peace River Cabins and Outdoors current information about the condition of the more remote accesses
  - A nice average paddling day is 40-50 km for medium exertion
  - Consult with Peace River Cabins and Outdoors for pre- and post-trip information, current conditions, and for help with <u>logistics, rentals and</u> <u>shuttles.</u>
  - The hot showers at our facility, or maybe a <u>wood fired hot tub experience</u>, make for a great ending to successful river tripping!
- Safety
  - Communication devices: For some, there is peace of mind to be gained by carrying some kind of communication device on your trip. Cell phone reception is sporadic along the length of the river but possible. Make sure to leave it off when not using to preserve battery power. Or carry a mobile charger.
  - Consider using Peace River Cabins and Outdoors as your emergency rescue contact
  - Wildlife sightings are common. Avoid feeding wildlife and have a plan for food storage

### 7) GEAR CHECKLIST

- There are numerous checklists out there. Here's one: <u>http://www.camping-expert.com/canoe-camping-checklist.html</u>
- We would add: 1) bear spray, make sure you know how to use it properly if need be 2) small axe and saw, 3) bird & plant identification guides, 4) water purification gear

## 8) MAPS, GUIDES, PUT-IN AND TAKE-OUT LOCATIONS

- The <u>Backroads Map Book for Northern Alberta</u> is a good basic river guide for short trips, available in many stores including drug stores and on Amazon. Topographical maps are also an option.
- For more detailed information on points of interest, takeout points, GPS coordinates and campsites, we recommend the Teresa Griffith Guides. See links to pdf files at the end of the guide. Or we can forward them on request for no charge by <u>email</u>.
- <u>Mark's Guide for Alberta Paddlers</u> is another one that is available at multiple sources such as Paddle Alberta and MEC, it has less detail than you might want for maps.



## 9) TERESA GRIFFITH DISTANCE GUIDE

This chart contains links to the Teresa Griffith guides up to #12. *For guides 13-25 or you are unable to download PDF's please <u>email Peace River Cabins and Outdoors</u>* 

Download the first 9 Guides (31 MB, PDF file)		Download the KMZ file (for Google Earth)
		Download the KMZ file (for Google Earth)
	Download the GPX file (for use in a GPS device)	Download the KMZ file (for Google Earth)

Guides #1-6	Starts at Hudson's Hope	Ends at Cotillion Recreation Area	Places along the way	Road access at the starting point?	km paddled each day	km from Hudson's Hope	km from Peace River
1 T Griffiths1Hudsons Hope.pdf	Hudson's Hope	Hudson's Hope	W.A.C Bennett dam, Peace Canyon Dam	yes	0	0	
2 T Griffiths2 Hudsons Hope to Halfway Rive	Hudson's Hope	Halfway River	Lynx Creek, Gates, Farrell Creek	yes	38	38	
3 T Griffiths3 Halfway River to Islands End.d	Halfway River	Island's End	Bear Flat, Waterfall, Cache Creek	yes	32	70	
4 T Griffiths4 islands End to 101km campsi	Island's End	101-km Campsite	Site C dam, Old Fort St. John, Taylor, 3 bridges	no	31	101	

5 T Griffiths5 101km campsite to Driftwooc	101-km Campsite	Driftwood Campsite	Beatton River, Raspberry Island, PR Corridor Prov. Park	no	32	133	
6 T Griffiths6 Peace River Corridor to Coti	Driftwood Campsite	Cotillion Rec Area	Clayhurst Bridge, Pouce Coupe River, Clear River	no	32	165	
Guides #7-14	Starts at Cotillion Recreation Area	Ends at <b>Peace Island</b>	Places along the way	Road access at the starting point?	km paddled each day	km from Hudson's Hope	km from Peace River
7 T Griffiths7 Cotillion to Many Islands.doc.p	Cotillion Rec Area	Many Islands Park	Beverly (Deadman's) Island	yes	40	205	
8 T Griffiths7 Cotillion to Many Islands.doc.p	Many Islands Park	Pratt's Landing	Montagneuse River, Carter Camp	yes	41	246	
9 T Griffiths7 Cotillion to Many Islands.doc.p	Pratt's Landing	Fort Dunvegan	Ksituan River, Dunvegan Suspension Bridge	yes	28	274	
10 T Griffiths10 Dunvegan to Camp Is	Fort Dunvegan	Camp Island	Green Island, Long Island	yes	42	316	
11 T Griffiths11 Camp Island to Tangent Parl	Camp Island	Tangent Park	Kieyho Park, Peace Valley Guest Ranch	yes	36	352	

<u>.</u>							
12 T Griffiths12 Tangent Park to Peace River.pc	Tangent Park	Town of Peace River	Mackenzie Cairn, Strong Creek Park, several historic sites	yes	24	376	0
13	Town of Peace River	Graham's Flat	Rail, highway and DMI bridge	yes	32	408	32
14	Graham's Flat	Peace Island	Encampment Island, 30-mile well	no	25	433	57
Quides #15-25	Starts at Peace Island	Ends at Fort Vermilion	Places along the way	Road access at the starting point?	km paddled each day	km from Hudson's Hope	km from Peace River
15	Peace Island	Sunny Valley	Whitemud River, Cadotte River	yes*	34	467	91
16	Sunny Valley	McCracken's Flat	Kulyna's Flats	yes	38	505	129
17	McCracken 's Flat	Notikewin Provincial Park	Horseshoe Bend	yes	42	547	171
18	Notikewin Provincial Park	Beaver Campsite	pipeline crossing, nice beach	yes	33	580	204
19	Beaver Campsite	Cigar Island	Big Bend	no	32	612	236
20	Cigar Island	Old Carcajou	Howard's Landing, Carcajou, Wolverine River	no	33	645	269
21	Old Carcajou	La Crete Ferry Campground	Armstrong Flat, Buffalo River, Keg River	yes*	31	676	300
22	La Crete Ferry Campgrou nd	Horse Point	Le Fleur's Post, rockhounding, Horse Island	yes	32	708	332
23	Horse Point	Aspin House Area	Moose Island, La Crete Landing, Etna's Landing	no	36	744	368

24	Aspin	Wieler's Landing	Hungry Bend, Gooseneck Point, Prairie Point	no	40	784	408
	House Area						
25	Wieler's Landing	Fort Vermilion	Big Island, Lawrence Island, Highway bridge, Buttertown	yes	28	812	436